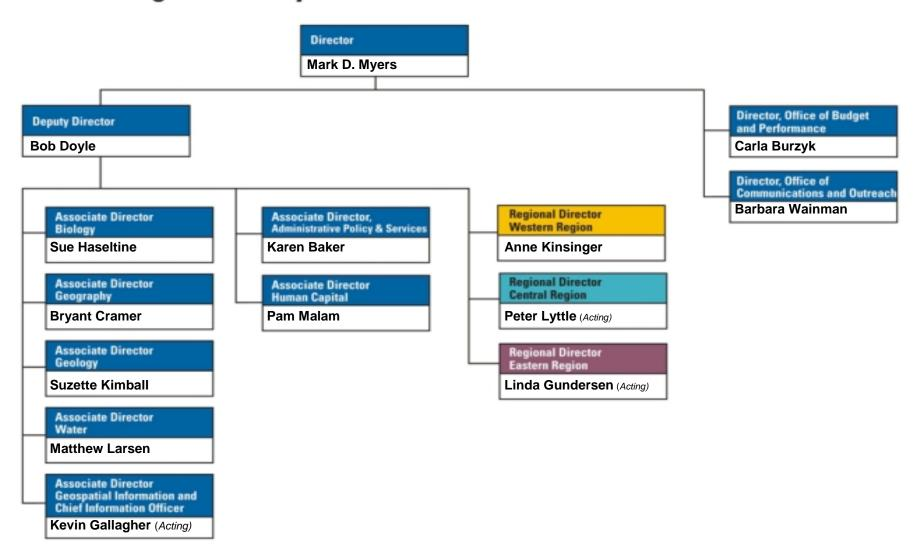


# **Organizational Context**





#### **U.S. Geological Survey**



# Hazard Response Executive Committee (HREC)

**Bureau Deputy Director, Chair of HREC** 

Regional Director(s) for the impacted area

Associate Director for the program associated with the hazard event

Senior Advisor for Science Applications, Bureau Emergency Management Coordinator

**Associate Director for Geospatial Information** 

**Associate Director for Administrative Policy and Services** 

Senior Science Advisor for Earthquakes and Geologic Hazards

**Chief, Bureau Office of Communications** 

**Chair of the Geospatial Information Response Team** 

**Emergency Management Specialist, HREC Coordinator** 



## **Hazard Response Executive Committee**

- Earthquake Hazards Program Coordinator
- Volcano Hazards Program Coordinator
- Landslide Hazards Program Coordinator
- Invasive Species Program Coordinator
- Coastal & Marine Geology Program Coordinator
- Water Resources lead for flooding/severe inland weather events
- Wildland Fire Science Lead
- Biological Threat Lead
- Bureau Operational Coastal Storm Team Lead
- Science Coastal Storm Team Lead
- Other Equivalent Event Coordinator, as needed



## **Geospatial Information Response Team (GIRT)**

- NGPO Co-chair (Wendy Budd)
- NCAP Coordinator Co-chair (John Crowe)
- NGPO Emergency Operations Coordinator (Craig Skalet)
- NGTOC Operations Response Coordinator (Kari Craun)
- EROS Operations Response Coordinator (Wayne Miller)
- Geography Operations Response Coordinator (Mike Hutt)
- HREC Coordinator (Dave Bortnem)
- SRV Operations Response Coordinator (Scott Wilson)
- NGPO Partnership Chief (Vicki Lukas)
- Eastern Region Director's Office Coordinator (Dan Cavanaugh)
- Central Region Director's Office Coordinator (Tracy Fuller)
- Western Region Director's Office Coordinator (Alan Mikuni)







#### **NWRC Science Response Vehicle**



#### Science Response Vehicle

NWRC maintains a Science Response Vehicle (SRV) capable of rapid deployment in response to natural disasters throughout the United States. It is equipped with computers, software, and plotters to provide spatial analyses during and after natural disasters. USGS personnel are available for deployment to meet the needs of the Nation in response to natural disasters. The SRV was used during the aftermath of Hurricanes Katrina and Rita.

#### Spatial analysis technologies to:

- Evaluate land use, recovery, and restoration
- Develop maps and imagery of critical infrastructure for first-responder
- Model biological impacts of natural hazards (hurricanes, earthquakes, and
- Help in emergency response and humanitarian search and rescue operations (mapping 911 calls)
- Provide rapid scientific monitoring and assessments of biological, geological, hydrological, and geographical resources
- Transfer of critical monitoring data.

#### Response capabilities to:

- Provide a scientific base of operations for sample collection and field
- Provide critical communications via the Internet through an onboard
- Provide potential capability for serving as a GPS-base station
- Provide satellite voice and data communications
- Receive TV signals through the satellite dish for weather and emergency
- Provide living quarters for scientific and response personnel




# **Mission – Natural Hazards**



#### **USGS Mission**

# USGS serves the nation by providing reliable scientific information to:

- Describe and understand the earth
- Manage water, biological, energy, and mineral resources
- Enhance and protect our quality of life
- · And...










#### **USGS Mission**

Minimize loss of life and property from natural disasters such as:

Landslides
Earthquakes
Volcanic Activity
Flooding
Wildfires
Biological Diseases



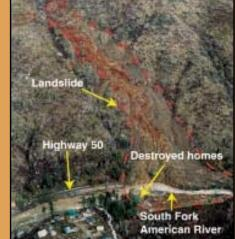




#### Landslide Hazards

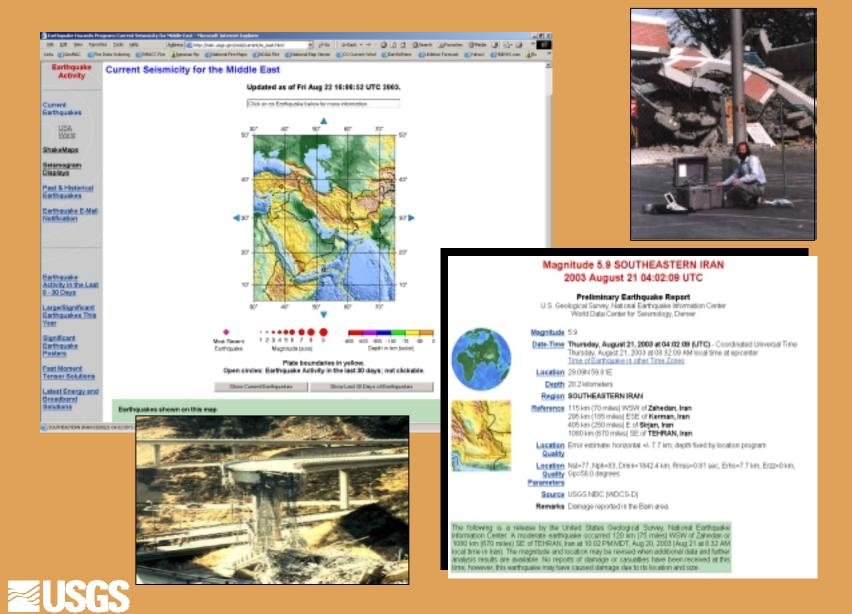


Alpine Debris Flow triggered by July 29, 1999 Thunderstorm – Colorado Front Range






### **Earthquake Monitoring**

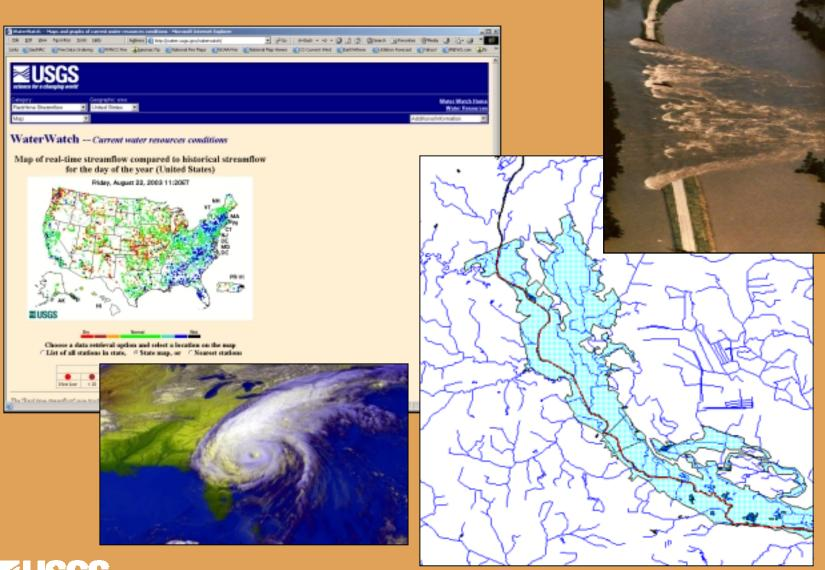


### Volcanoes



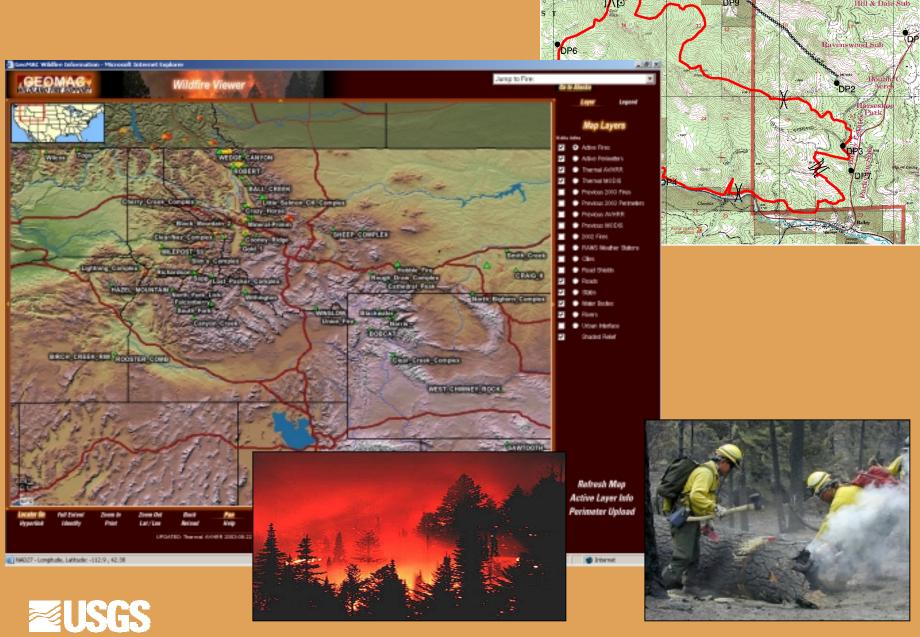
http://volcanoes.usgs.gov/

## Flooding



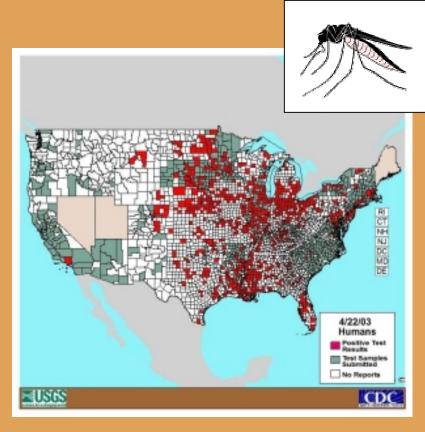


#### Wildfires



## **Biological Diseases**







Park Service.

Infected mule deer. Photo courtesy of National

# **Emergency Operations**

- Geospatial information coordination
- Liaison support DHS, NGA, CIA, DOI, etc
- National Security Special Events
- Homeland Security/Defense requirements gathering and planning
- Support for deployed geospatial experts
- Custom and sensitive products

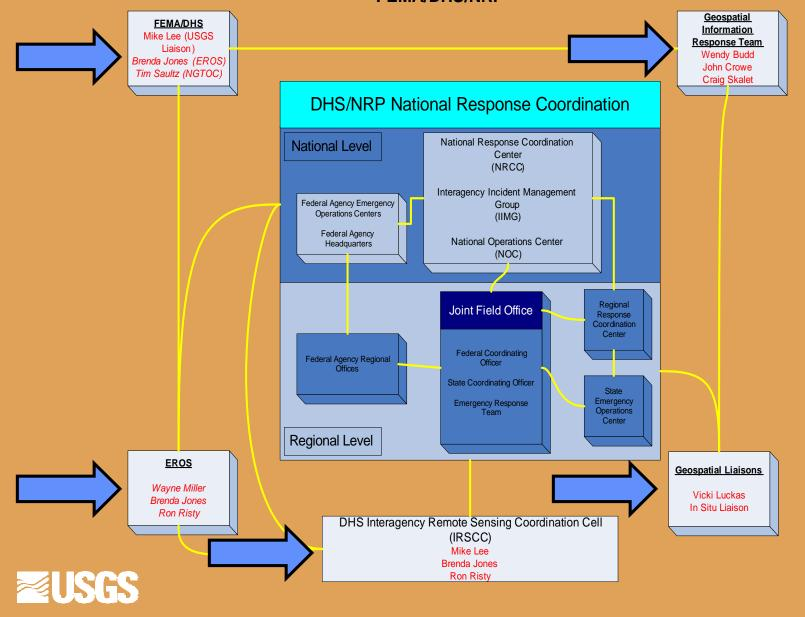


## Partnerships: Geospatial Liaison Role

- Partner engagement
- Targeted TNM data acquisition plan for each State
- Data discovery and documentation
- Implementation of best practices
- Data and information alignment
- Feedback from partners and users about products and services



#### FEMA/DHS/NRP



#### **Key Organizational Links:**

**National Response Framework** 

http://www.fema.gov/emergency/nrf/mainindex.htm

**NOAA National Weather Service** 

http://www.nws.noaa.gov/

**Federal Emergency Management Agency** 

http://www.fema.gov

**DOI Emergency Management** 

http://www.doi.gov/emergency/index.html

**USGS Emergency Management** 

http://www.usgs.gov/emergency/

**USGS GIRT Website** 

http://ngtoc.usgs.gov/girt/

**FEMA Incident Response** 

http://www.fema.gov/emergency/reports/index.shtm

**International Charter** 

http://www.disasterscharter.org/

**USGS NSDI State Liaisons** 

http://nmcatalog.usgs.gov/crreps/faces/crreps.jspx



#### **Key Data Links:**

**USGS Emergency Operations Portal** 

http://hdds.usgs.gov/EO/

**USGS The National Map Seamless Server** 

http://seamless.usgs.gov/

**USGS RMGSC Hazards Site** 

http://nhss.cr.usgs.gov/nhss/viewer.htm

**USGS** Rapid Data Delivery System (RDDS)

http://firedata.cr.usgs.gov/

**GEOMAC** 

http://geomac.usgs.gov/



## **Thank You!**

Craig Skalet

(303) 202-4306

cdskalet@usgs.gov

